
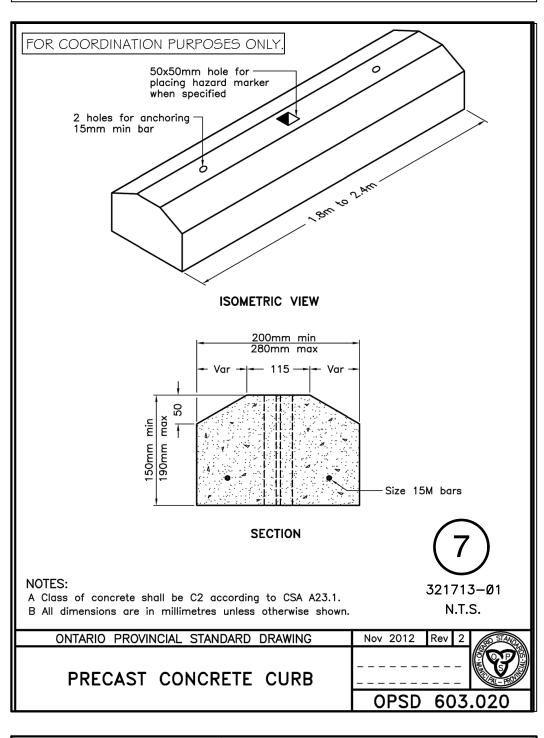
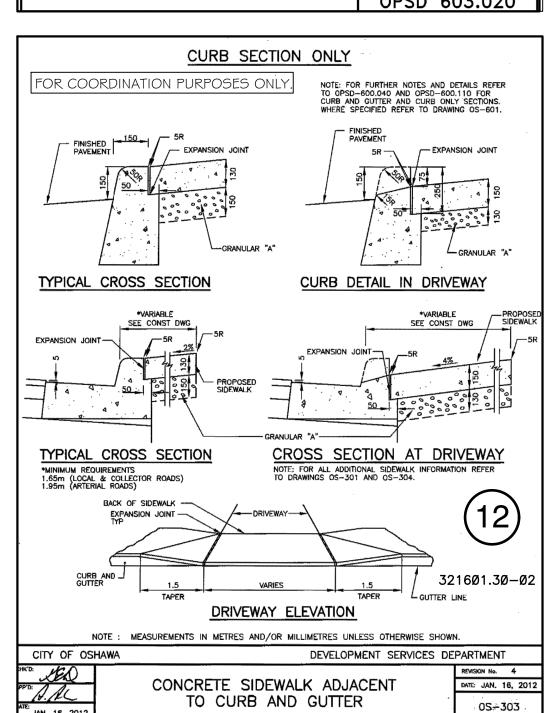
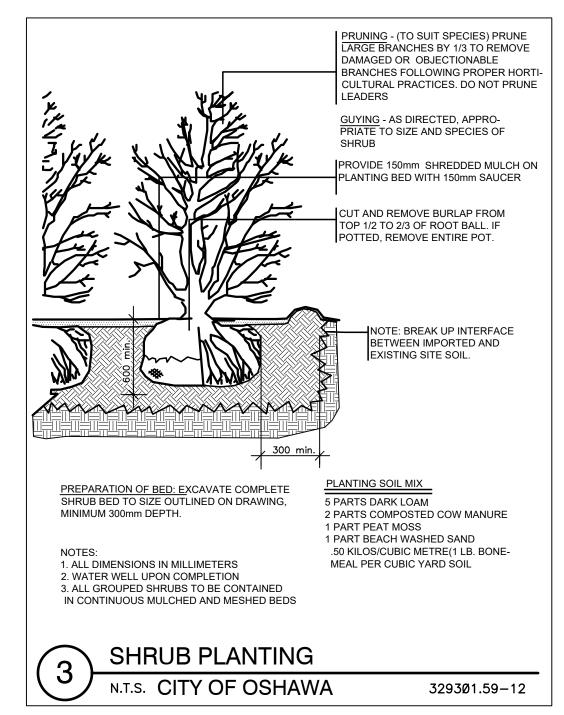


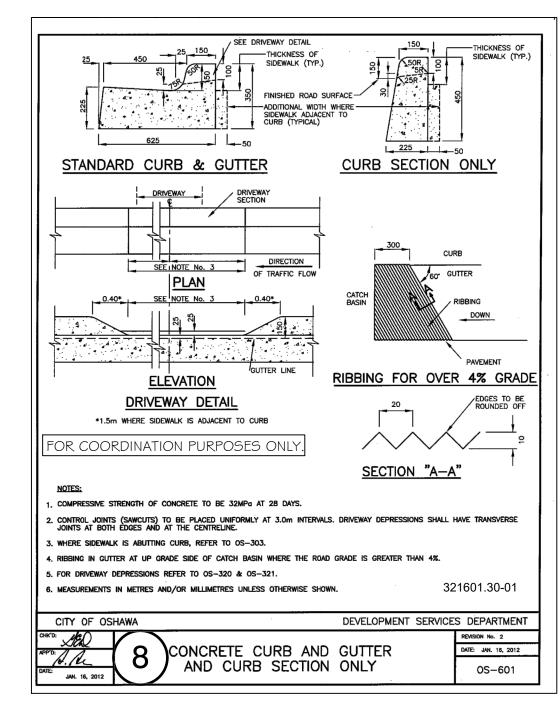
JAN. 16, 2012

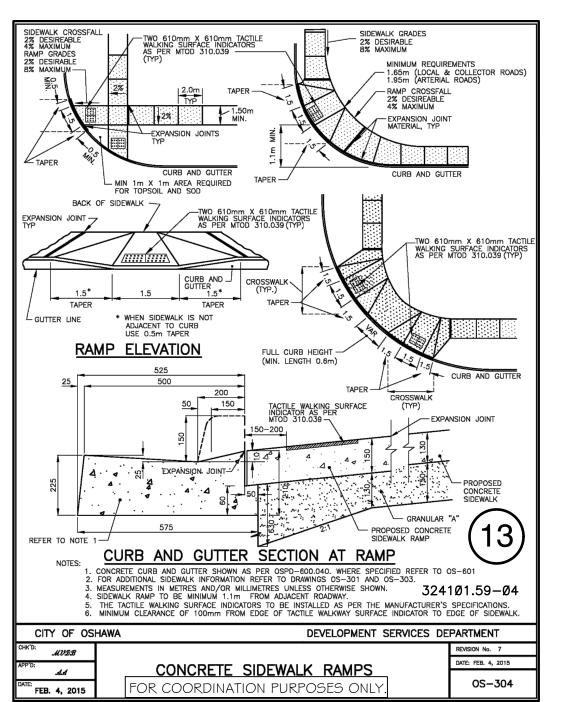


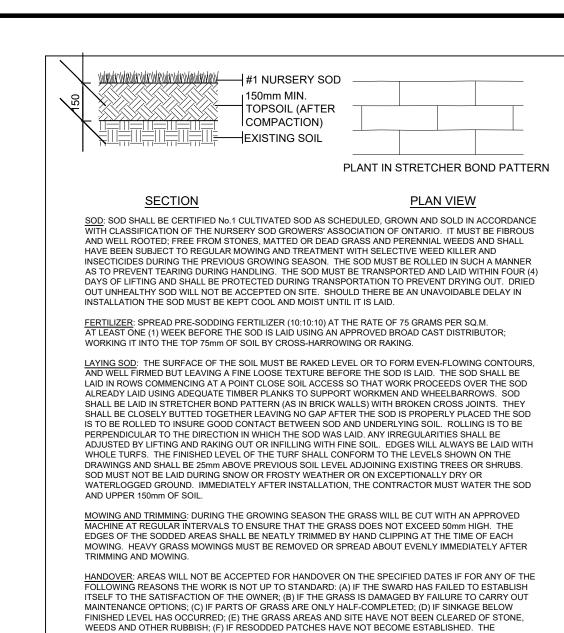


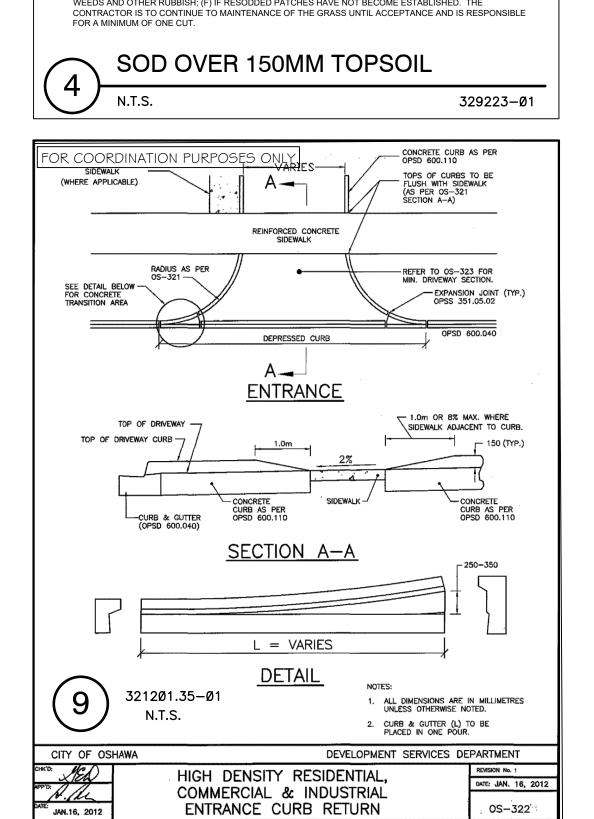


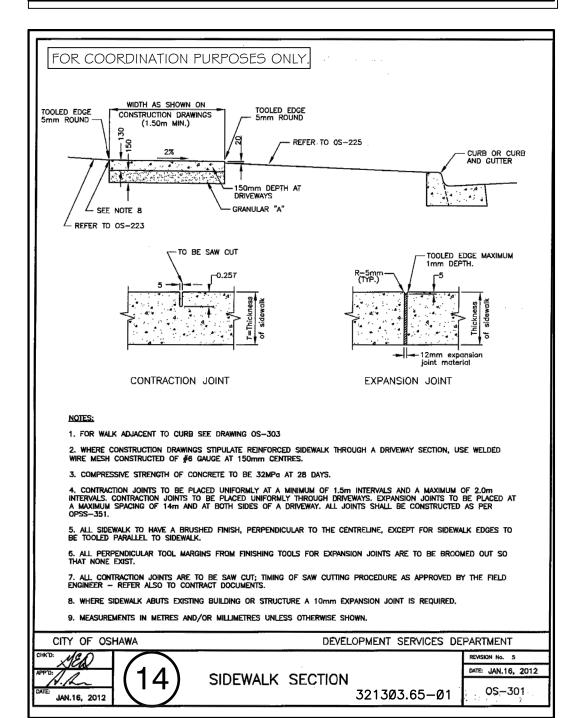


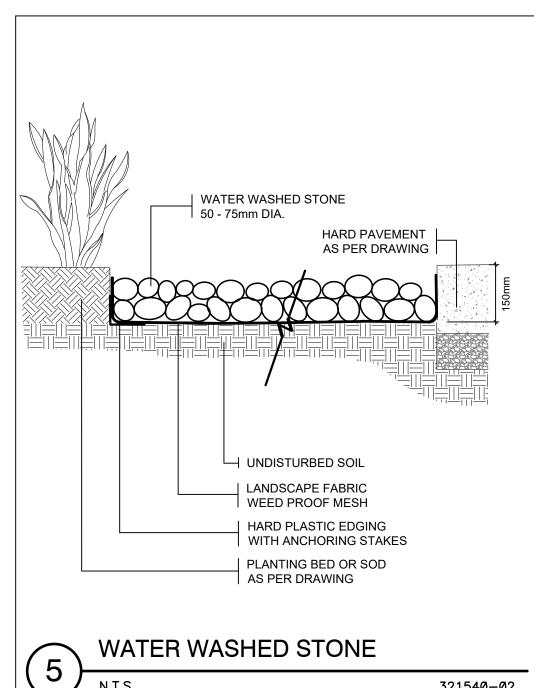





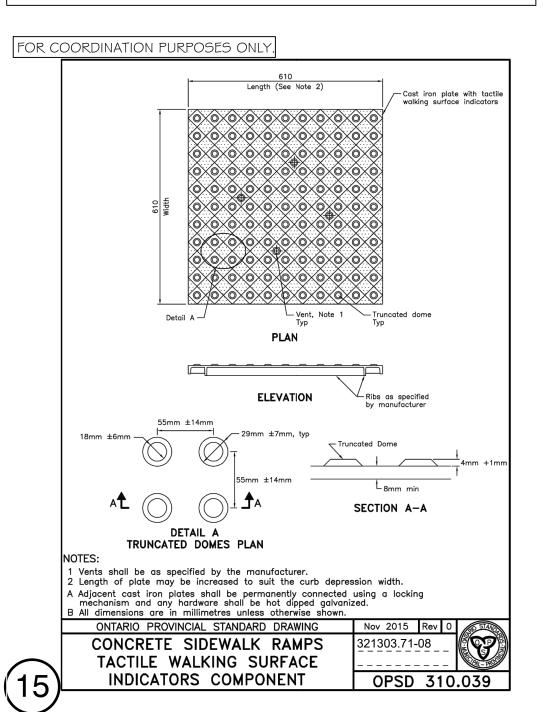


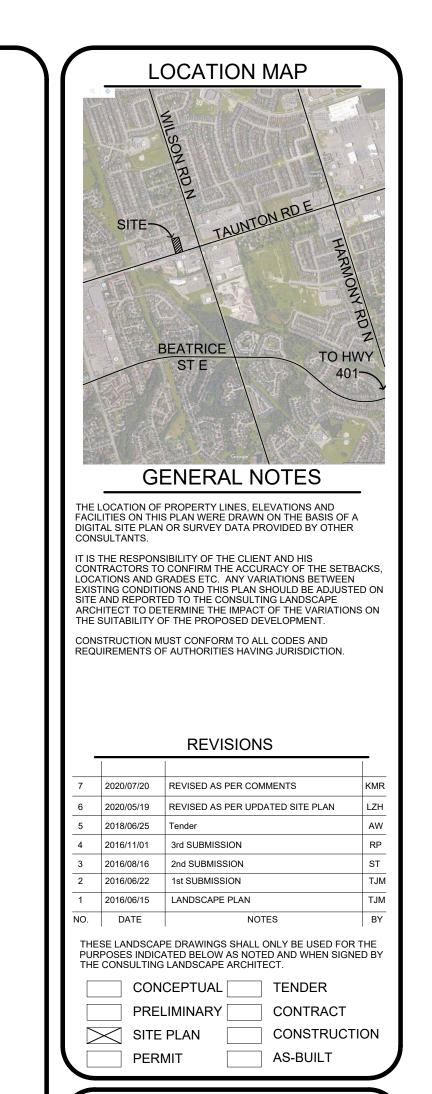















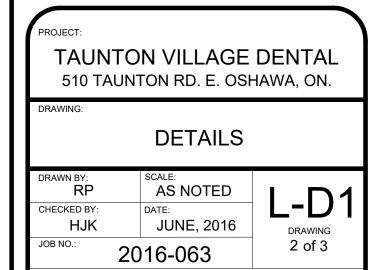


PICKERING, ON L1W 1R1 EMAIL INFO@HKLA.CA

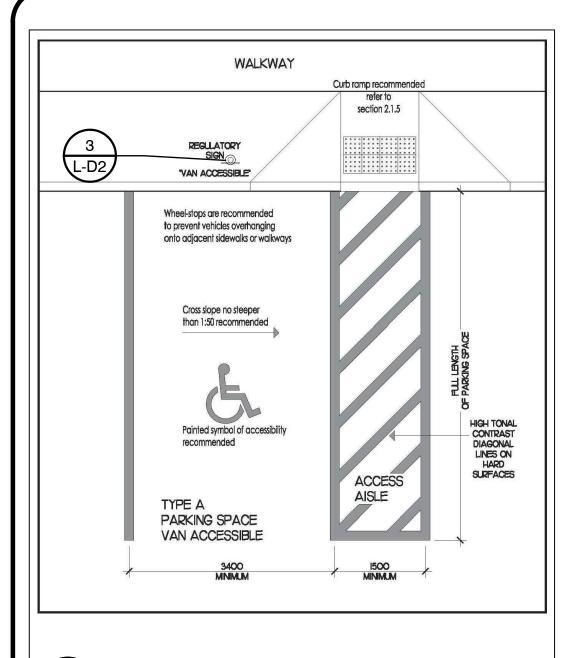
THESE DRAWINGS ARE INSTRUMENTS OF SERVICE AND THE LANDSCAPE ARCHITECT RETAINS OWNERSHIP OF THESE DRAWINGS. THEY ARE FOR SITE PLAN APPROVAL ONLY AND MAY REQUIRE FURTHER CONSTRUCTION DETAILING AND COORDINATION WITH OTHER ASSOCIATED PROFESSIONAL DESIGN SERVICES BEFORE ACTUAL TENDER AND CONSTRUCTION COMMENCES. DIMENSIONS ARE TO BE VERIFIED PRIOR TO CONSTRUCTION. DRAWINGS ARE NOT TO BE SCALED. IT IS ADVISED THAT CONTRACTORS CONTACT THE LANDSCAPE ARCHITECT PRIOR TO CONSTRUCTION TO ENSURE THE USE OF THE LATEST REVISED DRAWINGS. THE LANDSCAPE ARCHITECT IS NOT LIABLE FOR ERRORS OR OMISSIONS ARISING FROM UTILIZATION OF THESE PLANS BEFORE THE SAID DRAWINGS ARE SEALED, SIGNED AND DATED, AND THE LANDSCAPE ARCHITECT IS CONTRACTED TO PROVIDE CONSTRUCTION ADMINISTRATION AND CERTIFICATION SERVICES BY THE OWNER. ALL APPARENT

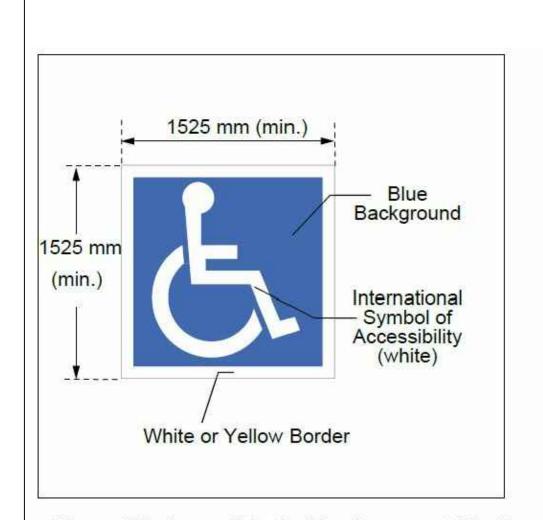
DISCREPANCIES ARE TO BE REPORTED IN WRITING TO THE

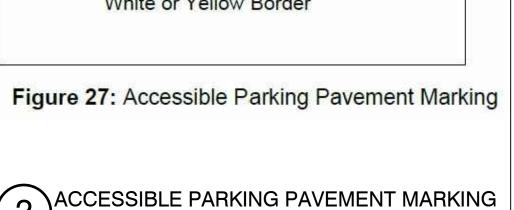
LANDSCAPE ARCHITECT BEFORE CONSTRUCTION COMMENCES



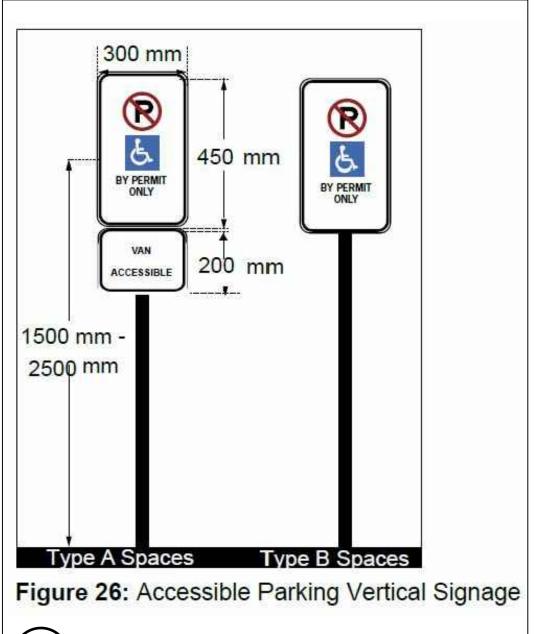
File #2016-063.DWG

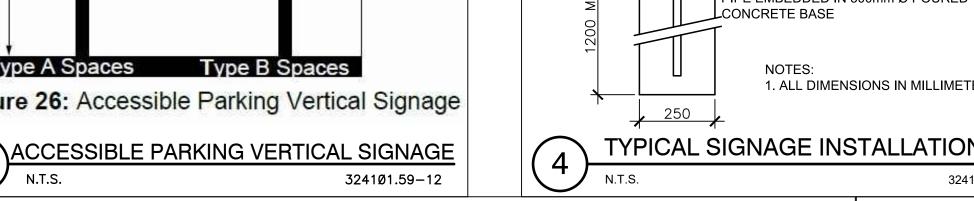


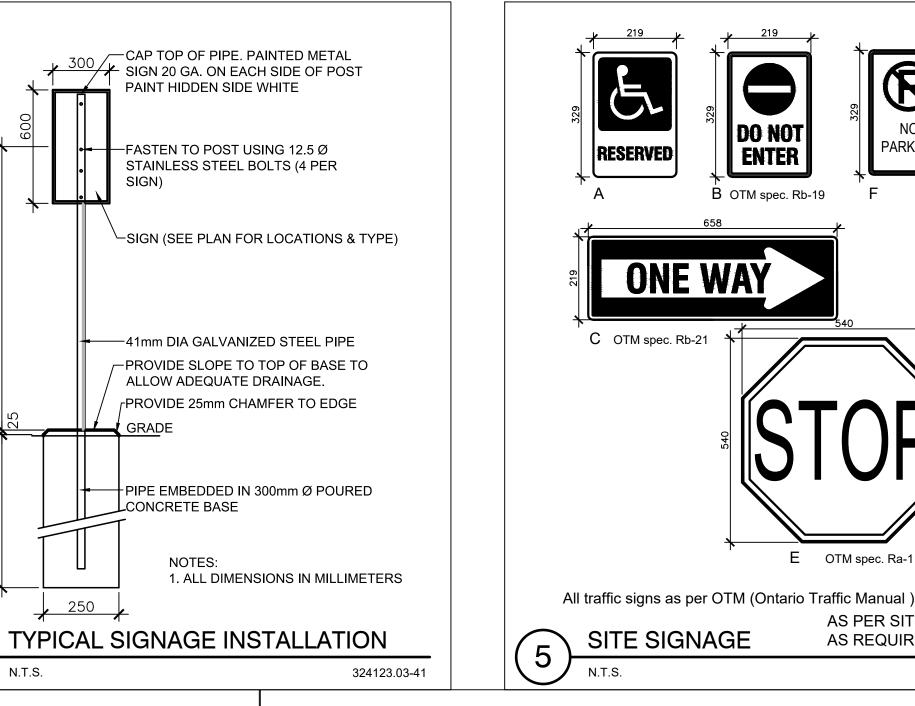


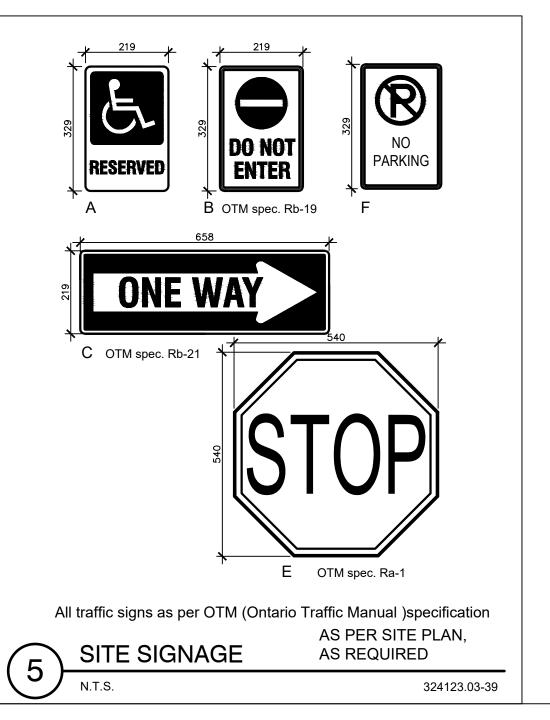


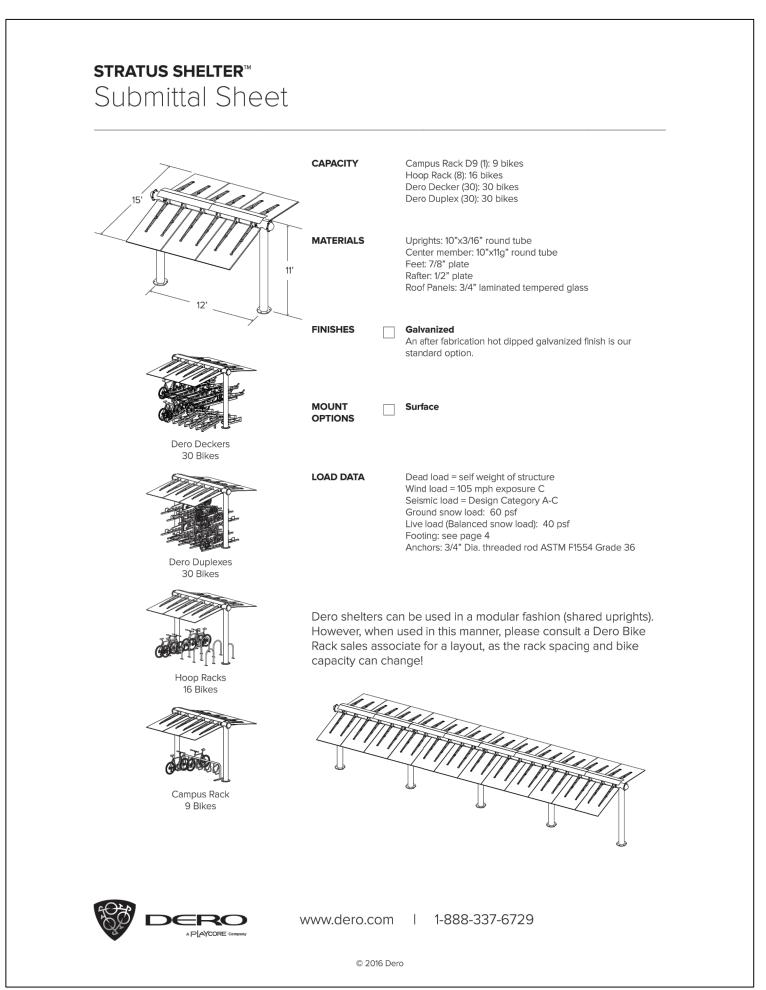
324101.59-11



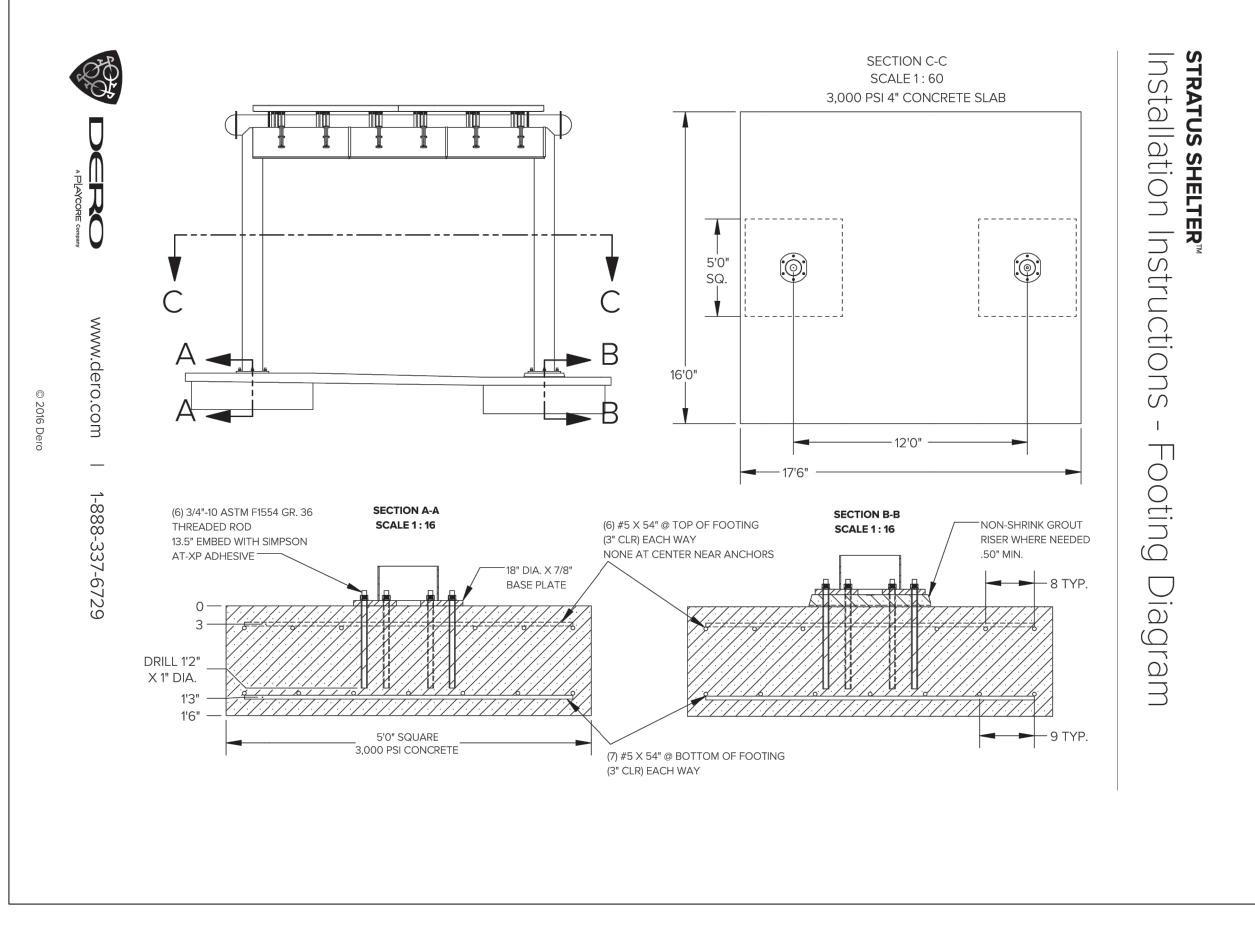


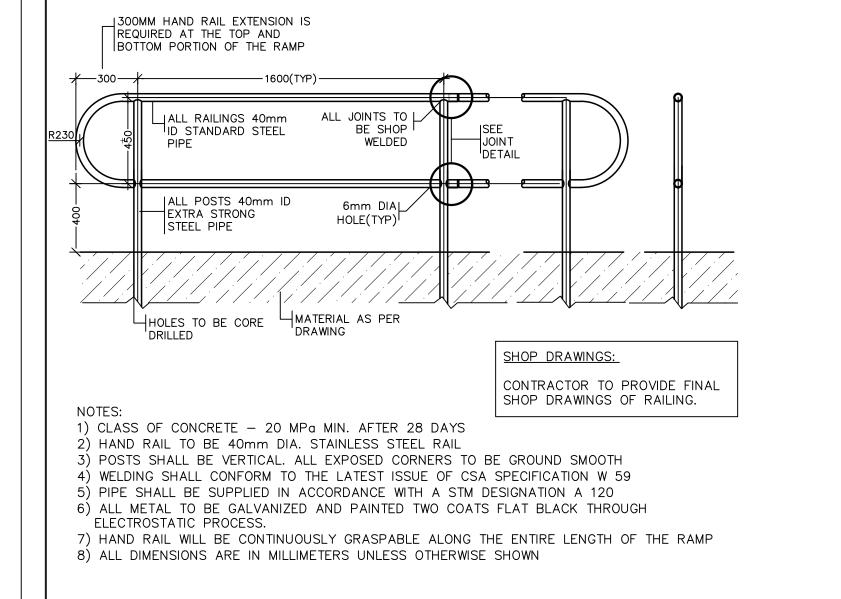




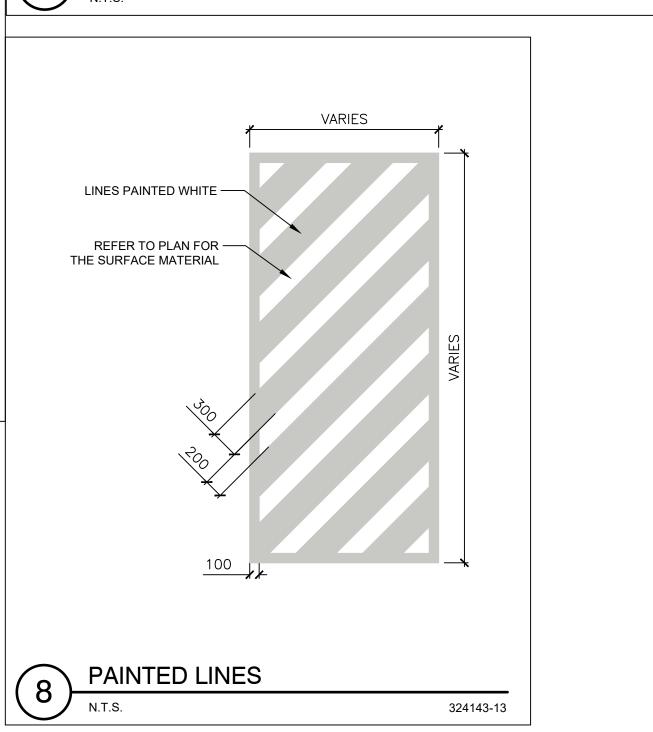



324102-01





**X 850MM STAINLESS STEEL PIPE HAND RAIL - ACCESSIBLE RAMP** 





**LOCATION MAP** 

BEATRICE

**GENERAL NOTES** 

IT IS THE RESPONSIBILITY OF THE CLIENT AND HIS CONTRACTORS TO CONFIRM THE ACCURACY OF THE SETBACKS, LOCATIONS AND GRADES ETC. ANY VARIATIONS BETWEEN

REVISIONS

2020/05/19 REVISED AS PER UPDATED SITE PLAN

THESE LANDSCAPE DRAWINGS SHALL ONLY BE USED FOR THE

PURPOSES INDICATED BELOW AS NOTED AND WHEN SIGNED BY

TENDER CONTRACT

AS-BUILT

CONSTRUCTION

2018/06/25 Tender

2016/06/22

DATE

2016/11/01 3rd SUBMISSION

2016/08/16 2nd SUBMISSION

2016/06/15 LANDSCAPE PLAN

THE CONSULTING LANDSCAPE ARCHITECT.

CONCEPTUAL

PRELIMINARY

SITE PLAN

PERMIT

EXISTING CONDITIONS AND THIS PLAN SHOULD BE ADJUSTED O SITE AND REPORTED TO THE CONSULTING LANDSCAPE

THE SUITABILITY OF THE PROPOSED DEVELOPMENT.

CONSTRUCTION MUST CONFORM TO ALL CODES AND

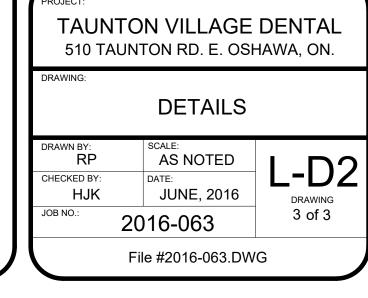
REQUIREMENTS OF AUTHORITIES HAVING JURISDICTION.

FACILITIES ON THIS PLAN WERE DRAWN ON THE BASIS OF A DIGITAL SITE PLAN OR SURVEY DATA PROVIDED BY OTHER



**ENVIRONMENTAL &** RECREATIONAL PLANNERS 599 LIVERPOOL ROAD TEL 905-839-5599 PICKERING, ON L1W 1R1 EMAIL INFO@HKLA.CA

THESE DRAWINGS ARE INSTRUMENTS OF SERVICE AND THE LANDSCAPE ARCHITECT RETAINS OWNERSHIP OF THESE DRAWINGS. THEY ARE FOR SITE PLAN APPROVAL ONLY AND MA REQUIRE FURTHER CONSTRUCTION DETAILING AND COORDINATION WITH OTHER ASSOCIATED PROFESSIONAL DESIG SERVICES BEFORE ACTUAL TENDER AND CONSTRUCTION COMMENCES. DIMENSIONS ARE TO BE VERIFIED PRIOR TO CONSTRUCTION. DRAWINGS ARE NOT TO BE SCALED. IT IS ADVISED THAT CONTRACTORS CONTACT THE LANDSCAPE ARCHITECT PRIOR TO CONSTRUCTION TO ENSURE THE USE O THE LATEST REVISED DRAWINGS. THE LANDSCAPE ARCHITECT NOT LIABLE FOR ERRORS OR OMISSIONS ARISING FROM UTILIZATION OF THESE PLANS BEFORE THE SAID DRAWINGS A SEALED, SIGNED AND DATED, AND THE LANDSCAPE ARCHITECT IS CONTRACTED TO PROVIDE CONSTRUCTION ADMINISTRATION AND CERTIFICATION SERVICES BY THE OWNER ALL APPARENT DISCREPANCIES ARE TO BE REPORTED IN WRITING TO THE LANDSCAPE ARCHITECT BEFORE CONSTRUCTION COMMENCES





N.T.S. 129313.07-04